250 KM FROM PARIS,

2h30 by train from Paris-Austerlitz station





LA CHÂTRE CENTRAL TOURIST INFORMATION BUREAU Tél. 02.54.48.22.64 - Fax 02.54.06.09.15

www.pays-george-sand.com 134 Rue Nationale - GPS : N46.58114° / E001.98675°



TO GEORGE SAND COUNTRY IN THE BERRY PROVINCE



CONTENTS

SITES TO DISCOVER P.4 NOT TO BE MISSED MUSEUMS CASTLES NATURAL SITES TOURS OF TOWNS AND VILLAGES RELIGIOUS HERITAGE

LEISURE AND RELAXATION P.12

CYCLING HORSE-RIDING SWIMMING

PICNIC AREAS WITH FACILITIES

CRAFT INDUSTRY AND GASTRONOMY

SHOPS AND CRAFT MARKETS FARM PRODUCE

PRATICAL INFORMATION P.18

CAPTION



Site linked to George Sand





Remarkable garden

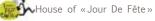


Tourist information point







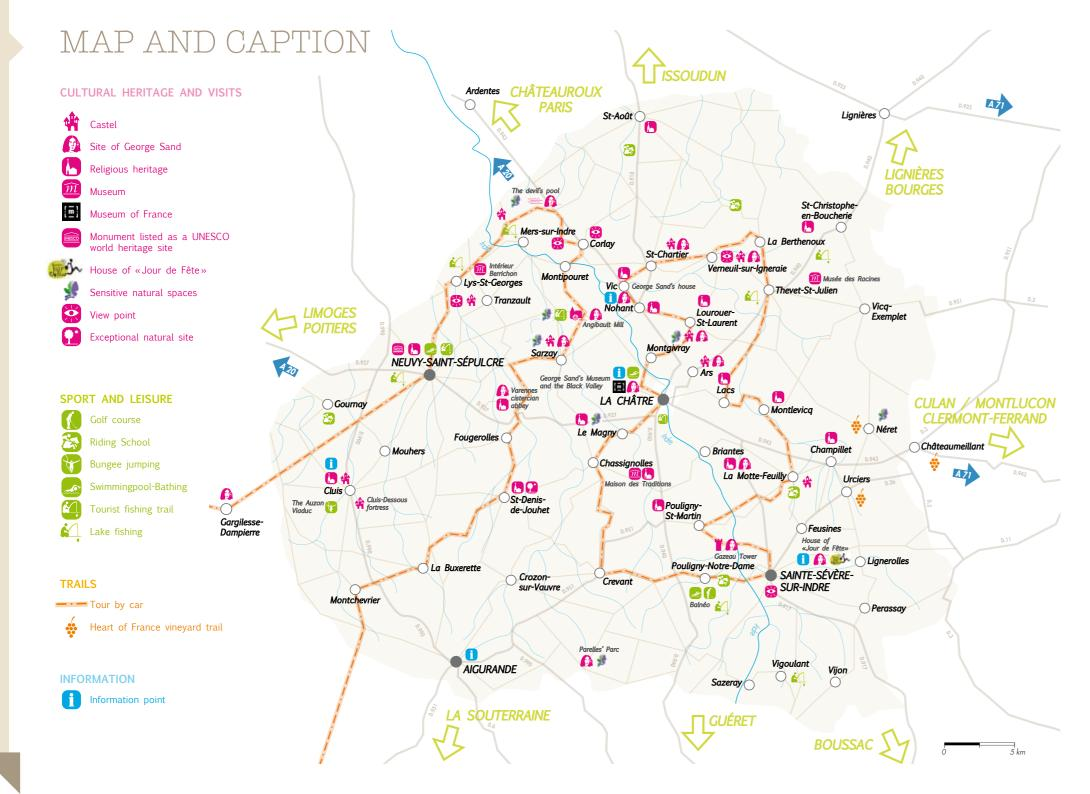




Sensitive natural spaces



What you have done!



INTRODUCTION

Welcome to George Sand Country

Take a break in this land of traditions. tales and legends, dear to George Sand, the kind godmother of the Berry region. Like a real travel book, this guide will show you the heritage, leisure activities, arts and crafts and gastronomy which make up the richness of this hilly country. Located between the Paris basin and the first foothills of the Auvergne, the southeastern portion of the department of Indre offers a perfect geological



and architectural diversity. Villages give a lively touch to small valleys and light up the hedged farmland with their roofs and bell towers.

George Sand, «the good lady of Nohant», liked to call it «The Black Valley »: «...all the uplands are wooded; that's what gives our background this lovely bluish colour which becomes purple and nearly black on stormy days». Upon the different stages of your stay, you will find the remembrance of this committed women thanks to the many sites which served as settings in her novels.

«if you come round, bon voyage! if you stay, good for you!»





NOT TO BE MISSED

January to December except the 01/01, 01/05. 01/11, 11/11 and 25/12



www.monumentsnationaux.fr

₩ N46.62544° E001.97542°

GEORGE SAND'S HOUSE









A refuge and a source of inspiration. George Sand grew up here and it is where she wrote most of her work: La petite Fadette, La Mare au Diable, and so on. Many famous guests came to work here including Liszt, Balzac, Chopin, Flaubert, Delacroix, and others.

A delightful garden. The garden laid out around the house shows how attached George Sand was to nature. It includes a vegetable garden, rose garden, orchard meadow, Romantic park and the family cemetery where she was buried.





磁

THE COMICAL WORLD

OF JACQUES TATI

HOUSE OF « JOUR DE FÊTE » IN SAINTE-SÉVÈRE-SUR-INDRE

This house takes you back in 1947 to the village of Sainte-Sévère, transformed at the time by the arrival of a film crew for the shooting of «Jour de Fête» by Jacques Tati. Visitors will go over the event through the look of a child who retained the shooting memories by filming them with a coffee mill. To be seen with family, 3D projections, film set, sounds, special effects! 70 minutes of laughter and thrills.



02.54.30.21.78

www.maisonde

₩ N46.48569°

jourdefete.com

maisondejour

defete.com

E002.06972°



MUSEUMS

MAISON DES TRADITIONS

CHASSIGNOLLES

The village of Chassignolles, from yesterday til today, is described by the British writer Gillian Tindall in his book entitled «Celestine: voices from a French Village». This chronicle of a village will lead you into the Chassignolles of the 19th century, at the doorstep of the Industrial Era. The traditional farm from «Boischaut Sud» encounters the peasants' lifestyle in the past century. The peasants' labour and their daily life are to be discovered on an exhibition space of over 1000 square metres through the re-creation of the cooper, blacksmith, clog maker's workshops. The museum also owns a fine set of agricultural machines which shows the development of land practices in the 19th and 20th centuries.

(Easter to Halloween

02.54.48.00.57

www.lamaison destraditions.org

™ maisontraditions@ wanadoo.fr

₩ N46.54147° E001.93903°

ANGIBAULT MILL



sunday 02.54.31.11.46

Halloweentuesday to

(2) Easter to

www.moulinangibault.fr

> moulinangibault@ orange.fr

₩ N 46.62483° E001.90728°

MONTIPOURET

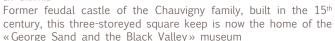
It's countryside setting includes a seven hectare meadow, through which runs the Vauvre. This river, which flows into the Indre, feeds the millstream which turns the mill's water wheel. Inside, you can see the whole mechanism lovingly

restored, as well as an exhibition on the life of a miller. This is the actual mill where George Sand's novel Le Meunier d'Angibault⁽¹⁾ is set. Activities, picnic area, excellent fishing, hall and facilities for country fairs.



GEORGE SAND'S MUSEUM AND THE BLACK VALLEY

LA CHÂTRE



> Permanent exhibition on George Sand showing the work and political commitment of this writer.

> Exhibition of traditional local artefacts: headdresses, paintings

> Collection of some 3000 stuffed birds from around the world. Audioguide available in French and English.







musee. georgesand @wanadoo.fr

₩ N46.58192° E001.98994°

do not forget

(~) May to September

02.54.30.05.91

- ₩ N46.63761° E002.06906°
- June to Sept.wed. to sun.
- 02.54.30.81.55
- ₩ N46.64203° E001.82378°

All year round

02.54.31.32.25

wanadoo.fr

E001.90547°

₩ N46.60000°

www.sarzay.com

MUSÉE DES RACINES

THEVET ST JULIEN

Roots, branches, stumps - sculptures made by Mother Nature to which Abbé Aymon, priest at Thevet Saint Julien from 1941 to 1987, gave life.

INTÉRIEUR BERRICHON

LYS ST GEORGES

The former castle gardener's cottage houses a re-created local interior from the end of the 19th century.

CASTLES

SARZAY CASTLE

SARZAY

Ancient feudal fortress dating from the 14th and 15th centuries. Sarzay appears as if by magic on a bend in the road. From under the superb roof structure at the top of its towers, you can see the surrounding



countryside of the 'Black Valley'.

George Sand's novel Le Meunier d'Angibault⁽¹⁾ is set here.

June to Sept.

02.54.31.08.64



- chateaudu coudray@ wanadoo.fr
- ₩ N 46.65606° E002.02883
- Ouring temporary exhibitions.
- 02.54.48.22.64
- ot.la-chatre

 ot.la-chatre pactlachatre.com
- ₩ N46.59997° E002.00336°

LE PETIT COUDRAY

VERNEUIL SUR IGNERAIE

Fortified manor house dating from the 14th century, one of its facades was remodelled in the 19th century. It was here, in 1830, that Baroness Aurore Dudevant, the future George Sand, met Jules Sandeau.



ARS CASTLE

LOUROUER SAINT LAURENT

A beautiful dwelling with medieval origins, remodelled during the Renaissance. It once belonged to Gustave Papet, doctor and friend of George Sand. She set several scenes of her novel Les Beaux Messieurs de Bois Doré⁽²⁾ here.

do not forget

MONTGIVRAY CASTLE

CLUIS MANOR

MONTGIVRAY

Only the grounds of the castle are open

02.54.06.10.36

02.54.31.21.06

N 46.54433° E001.74861°

This manor house dating from 15th and 17th centuries, which is now the Town Hall, has carved wooden panelling, four Aubusson tapestries from the 18th century, and a wooden fireplace dating

The castle was previously the property of Hippolyte Chatiron, George

Sand's half brother, and then of Solange Sand, her daughter.

from the reign of Louis XIII (17th).

CLUIS-DESSOUS FORTRESS

CLUIS

This fortress dating from the 12th and 15th centuries includes a fortified entrance made up of the remains of a drawbridge with towers on either side.

NATURAL SITES

THE DEVIL'S POOL

MERS SUR INDRE

La Mare au Diable(3), one of George Sand's most famous novels, «a little chef d'oeuvre», as Sainte Beuve called it. Guided tours on request.

PARELLES' PARC

CREVANT

A natural site which inspired George Sand:

«... it was an oasis of granite and greenery, a maze where all was refuge and mystery» (Nanon). A natural site of more than 32 acres, lined with heavy

granite rocks. This remarkable spot inspired George Sand for her rustic stories. Her novel «Nanon» partly takes place there.

Air theatre every 2 yearsfree visit

02.54.31.22.13

www.cluis.fr

₩ N46.54433° E001.74861°

Guided tours on request.

Except during the

hunting season

02.54.31.06.52

₩ N46.68462° E001.87094°



02.54.06.38.07

o.t-aigurande@ wanadoo.fr

₩ N46.45931° E001.93700°

do not forget

02.54.62.10.00

№ N46.56367° E001.97156°

02.54.31.31.02

₩ N46.60042° E001.90403°

02.54.31.41.67

₩ N46.56814° E002.14639°

02.54.06.10.36

₩ N46.59992° E001.97147°

02.54.31.22.13

www.cluis.fr

₩ N46.54278° E001.73103°

May to October

02.18.03.00.01

₩ N46.54444° E001.84416°

BEAUREGARD GARDENS

IF MAGNY

A 2.3 km path among the vineyards.

SARZAY'S ORCHARDS

FERRIERES'S PATHS

Path in the middle of wash-houses, ponds and sources.

URMONT'S LANDS

MONTGIVRAY

Path along the river Indre.

THE AUZON VIADUC

Built in 1899, this former railway viaduct is made up of twenty arches, and is 500 metres long and 42 metres high. This viaduct is regularly used by walkers and pilgrims on their way to Saint James of Compostela. Bungee jumping.

THE IDEAL APPLE ORCHARDIN

ST DENIS DE JOUHET

Every weekend, you can come and witness the birth of a park dedicated to fruit trees from Prehistory until now, original collections, forgotten fruit shapes, ancient and regional varieties.

TOURS OF TOWNS AND VILLAGES

02.54.30.81.55

₩ N46.64139° E001.82319°

Private castle Guided tours on request.

LYS SAINT GEORGES

George Sand wrote of this tiny picturesque village: «a poetic parish in sublime surroundings». Walking through the village, you will see the 14th and 16th century castle, «where Ludovic Sforza languished 80 months » The Black Valley by George Sand, the church of Saint Léger (13th and 15th centuries), the Parliament House, and a stall for shoeing oxen. On the road to Neuvy, you will see a charming tiny leper chapel (13th century).

LA CHÂTRE

A TOWN WITH THE LABEL « VILLE ET MÉTIERS D'ART »

Ebbes VI, youngest son of Raoul de Deols, Lord of Châteauroux/Cistercian monks settle along the river Indre and initiate economic developpment with the construction of mills. Located in a cattle-breeding region watered by the river Indre, the town, by the Middle Ages, already possessed numerous tanneries, and a district is still so named today. La Châtre is a dynamic city with more than 4700 inhabitants. Since 1996, La Châtre is setting up craftmen shops in its ancient area. While striding the historical route of the town, you will discover the expertise of glass-makers, ceramists, hurdy-gurdy maker, leather workers,...





Tourist information Office

02.54.48.22.64

₩ N46.58114° E001.98675°

Tour on foot of the town centre. lasting about one and half hours. Map available from the Tourist information Office.

SAINTE SÉVÈRE

A VILLAGE HIGHLIGHTED BY JACOUES TATI

of her novel Mauprat in this village.

During the 13th century, the fort, of which only the ruined keep and the ramparts surrounding the town remain, was an advanced citadel of the Province of Berry, on the frontier with Limousin. The hundred years war saw the town taken by the English and liberated by Duguesclin, a royal constable, after a famous siege in 1372. You enter the town via the drawbridge gate (15th century) and emerge onto the market square with its covered market dating from 1696, and its calvary built in 17th century. This is the same market square which features in Jagues Tati's 1947 film Jour de Fête. George Sand set the action







02.54.30.69.02 02.54.30.50.28

www.saintesevere.com

wanadoo.fr

₩ N 46.48569° E002.06972°

Tour of the town on foot. Bike rental at the tourist bureau (see p.13) GPS Visioguide: heritage trail and playgrounds for children around the village.

02.54.31.22.13

www.cluis.fr

₩ N46.54433° E001.74861°

Guided tours on request.

(2) Guided tour

from the end

tuesdays at

02.54.30.86.28

E001.80853°

₩ N 46.59567°

July to August,

3.30 pm (other

times on request)

CLUIS -

A must see:11th century fortress, 15th century castle, 13th century church, 17th century covered market, with a particularly attractive roof structure.

RELIGIOUS HERITAGE

BASILICA OF NEUVY ST SÉPULCHRE

INSCRIBED ON THE UNESCO'S WORLD HERITAGE LIST

Neuvy owes its name to the basilica built there during the 11th and 12th centuries on the model of the Holy Sepulchre Church in Jerusalem. This Church is on the way to Saint James of Compostela. Moreover, in 1257, Cardinal Eudes, Papal legate, gave three drops of the precious blood of Christ to the church, which began a tradition of pilgrimage to the basilica on easter monday. During the summer there is an exhibition in the rotunda.



Every day from 9 am to 5 pm

₩ N46.62544° E001.97542°

Every day during the summer season.

02.54.31.07.37

₩ N46.62350° E002.01256° CHURCH OF SAINT ANNE

NOHANT

Built in the 12th and 13th centuries, this church owes its fame in part to the proximity of George Sand's house. However, its picturesque style which is completed by a 'guenillère'(1), means it is interesting in its own right. It also houses carved stone capitals and some traces of frescoes.

CHURCH OF SAINT LAURENT

LOUROUER SAINT LAURENT

Built during the 12th and 13th centuries, and restored during the 15th and 16th centuries, the church of Saint Laurent was classified as an historical monument following the discovery of its frescoes in 1987.

VARENNES CISTERCIAN ABBEY



Part of the church and the Abbot's house, George Sand mentioned it in her novel Les Beaux Messieurs de Bois Doré⁽²⁾.

Free visit outside only.

₩ N46.58553° E001.86617°

Guided tours on request.

02.54.31.07.37

N 46.63861° E001.95908°

Information and leaflets available from the Nohant Tourist Information Bureau

SAINT MARTIN'S CHURCH

Its frescoes from the 12th century were discovered under several layers of whitewash by the Abbé Périgaud in 1849. George Sand intervened by getting the appropriate government ministry involved, and after a report by Prosper Mérimée (writer and friend of George Sand), the church was very quickly made a listed historical monument.



do not forget

CHURCH OF NOTRE DAME

LA BERTHENOUX

Built early in the 12th century, formerly part of a Benedictine monastery. It houses a very interesting collection of capitals representing the fight between good and evil.

(2) Every day except tuesday

₩ N46.66117° E002.06117°

SAINT-HILAIRE CHURCH

I A MOTTE FEUILLY

In the vicinity of the castle stands a small and sober rural chapel where Charlotte d'Albret (Cesar Borgia's wife) retired from 1504 to 1514. It houses the elaborate tomb of the duchess of Valentinois by M. Claustre.

CHURCH OF SAINT PAXENT

Church built during the 12th and 13th centuries, dedicated to the martyrs Saint Etienne and Saint Paxent.

Every day

Every day

N 46.54433° F001 74861°

(2) The Fine Gentlemen of Bois Doré

(1) a porch where beggars used to sit

WALKING

THE WILDLIFE WITH INDRE NATURE AND LE PAYS DE GEORGE SAND

that you will discover step by step. Take binoculars.





GR 46

190 km from Bridoré (Indre et Loire) to Boussac (Creuse) passing through the Boischaut-Sud area via Lys Saint-Goerges, Tranzault, Sarzay, La Châtre, Briantes, Pouligny-Notre-Dame, and Sainte Sévère.

Topoguide FFRP avalaible.

The 4 paths

package costs

5 euros, i.e. 10

Available in the

the Maison des

Chassignolles, the

tourist agency in

Nohant and the

tourist office in

Sainte-Sévère.

Traditions in

euros for 8 paths.

centre in La Châtre.

GRP «SUR LES PAS DES MAÎTRES SONNEURS» —



Over 175 km leading you through the countryside that was search for a certain kind of music.



SHORTER WALKS

Around 30 parishes have signposted walks going from 4 km to 23 km. The colour of the signposts denotes the length of the walk less than 8 km. 8 to 16 km. more than 16 km.

GR 654 SAINT JAMES OF COMPOSTELA

from Vezelay towards the Creuse valley, 110 km through George Sand Country.



Leaflets containing descriptions of walks are available for the following villages Briantes. La Berthenoux. Chassignolles, Cluis, Fougerolles, Gournay, Le Magny, Lys Saint Georges, Mers sur Indre. Montipouret. Montlevic, Mouhers, Montgivray, Nohant-Vic, Neuvy Saint Sépulchre, Pouligny Notre Dame, Perassay, Saint Chartier, Sainte Sévère sur Indre, Tranzault, Thevet Saint Julien, Verneuil sur Igneraie, Vicq Exemplet, Vigoulant.

CYCLING

IN THE FOOTSTEPS OF FRANÇOIS THE POSTMAN ROUND SAINTE SÉVÈRE SUR INDRE



in Sainte-Sévère who wish to travel through the roads of Tati's film «Jour de Fête»! A tour round Sainte-Sévère of 7 to 12 miles long.



Cycloguide on

the tourist bureau

02.54.30.69.02

i.stsevere
 i.stsevere
 i.stsevere
 i.stsevere
 i.stsevere
 i.stsevere

₩ N 46.48658° F00206989°

wanadoo.fr

Rental bike at





sale at the tourist information centre in La Châtre

CYCLOGUIDE «BERRY ON BIKE»

Make the most of the 24 cyclotourist routes (12 in the Cher and 12 in the Indre) in order to discover places with a unique environmental and historic heritage. Going down small and peaceful roads, these routes of 37 to 68 miles long can easily be combined with one another. For everybody, from beginners to experienced ones.



 ot.la-chatre

 ot.la-chatre pactlachatre.com

₩ N46.58114° E001.98675° 134 r. nationale La Châtre. GPS Visioguide

HORSE-RIDING

DOMAINE ÉQUESTRE DE CALYPSO 🗆

LA BERTHENOUX

Horse, ponies, accompanied rides, practice ring, lessons, livery stables. Tél. 06.03.41.03.72

www.domaine-equestre-calypso.com carodevallois@aol.com GPS: N46.67008° / E002.05261°

PONEY-CLUB

LA MOTTE-FEUILLY

Tél. 02.54.31.49.21

www.lamottefeuilly.skyblog.com GPS: N46.54347° / E002.08908°

CLUB HIPPIQUE DE BOISCOURAUD

GOURNAY

Horse, ponies, accompanied rides, practice ring, lessons, livery stables. Tél. 06.12.65.54.80 or 02.54.30.98.36 clubhippiqueboiscouraud@wanadoo.fr GPS:N46.60836° / E001.76564°

VALLÉE NOIRE ATTELAGES

SAINT AOÛT

Carts and traps for hire Tél. 02.54.36.67.29

www.roulotte-vacances.com GPS: N46.71203° / E001.96525°

LES CRINS BLANCS RIDING STABLES

POULIGNY NOTRE DAME

Lessons, accompanied rides. Tél. 02.54.30.25.05 or 06.77.48.88.69 www.lescrinsblancs.com

SWIMMING

02.54.48.59.60

piscinedelachatre.fr







N 46.48417° E002.00672°

02.54.30.82.51

LA CHÂTRE

COVERED SWIMMING POOL

Fun pool, main pool, sauna, slides, and open air pool. outdoor in summer.

POULIGNY NOTRE DAME

BALNEOTHERAPY CENTRE 'LES DRYADES'

indoor and outdoor swimming pools, Jacuzzi, sauna, fitness room, beauty care 'à la carte' or subscription tarifs available.

NEUVY -

N46.59283° E001.79964°

LOCAL SWIMMING POOL ON THE CAMPSITE

do not forget

FISHING

List with rules for fishing available from the tourist information bureau

BUNGEE JUMPING THE AUZON VIADUCT

Tél. 06.03.61.58.19 - N46.54278° / E001.73103°

GOLF

DOMAINE DES DRYADES

INTERNATIONAL 18 HOLE GOLF COURSE POULIGNY NOTRE DAME Tél. 02.54.06.60.60 - www.les-dryades.fr N46.48461° / E002.00731°

PICNIC AREAS



BRIANTES VAUDOUAN PICNIC AREA LA CHÂTRE CHAMP DE FOIRE PICNIC AREA LE MAGNY OSSANS PICNIC AREA LYS ST GEORGES FONDEVILLE PICNIC AREA NOHANT CLOSE TO THE FORMER RAILWAY STATION MONTIPOURET THE MEADOW SURROUNDING ANGIBAULT MILL MONTGIVRAY OPPOSITE THE CASTLE, NEAR THE BRIDGE POULIGNY NOTRE DAME AT LIGNY POND THEVET SAINT JULIEN LA VAUZELLE LEISURE PARK VERNEUIL SUR IGNERAIE LES COCHETS PICNIC AREA. ON THE BANKS OF THE RIVER IGNERALE VIJON "PEUPLÉ" PICNIC AREA

VIGOULANT NEXT TO THE VILLAGE POND, WITH CHILDREN'S PLAYGROUND

SHOPS AND CRAFT

A comprehensive list of craftsmen is available in the tourist bureaux.

POTTERY

ATELIER DOMINIOUE FOREST

Terre vernissée Tél. 02.54.48.63.71 - 8 place Laisnel de la Salle - La Châtre

THE ATELIER OF THE BLACK VALLEY POTTERIES

Guided tours on request for groups Tél. 02.54.31.01.27 - www.poteries-valleenoire.com Le Bourg - Verneuil sur Igneraie

ELISABETH PORTIER

Ceramics and patchwork / Workshop and exhibition every day - Tél. 02.54.31.02.71 - http://elisabeth.portier.free.fr Le Bourg - Saint Chartier



MERLE-REMOND WORKSHOP

Ceramics Tél. 02.54.30.09.87 - Vicq-Exemplet

ATELIER MARIT KATHRINER ET LAURENT DUFOUR

Ceramics and porcelain Tél. 02.54.30.95.64 - 13 rue Venôse - La Châtre

PAINTINGS

FRANÇOISE AMADOR

Studio and classes Open Tuesday through Saturday, from 2:30 - 4.30 pm Tél. 06.60.13.18.07 - 4 rue Saint Pierre - La Châtre

SADDLER AND LEATHER CRAFTSMAN

WORKSHOP/SHOP « SASHEE » - BARBARA BLONDEAU Tél. 02.54.48.13.24 - 132 rue nationale - La Châtre

DECORATIVE ARTS

ECOFLORE' DRIED FLOWER WORKSHOP

Natural production of dried flowers and cucurbitaceous fruits. Workshop, exhibition and shop. Guided tours all year round on request all year round-9 am-7pm Tél. 02.54.48.53.22 - Le Bourg - Saint Chartier

DESIGNER/GLASSMAKER

Clair de Lumière design and restoration of hand crafted stained glass. Tél. 02.54.48.53.22 or 06.65.33.57.11 - www.clairdelumiere.odexpo.com 14 rue Alapetite- La Châtre

CHRISTINE FONTENELLE - ATELIER SARRANCOLINE

Decorative painting on all support. Workshop open tuesday through saturday, from 2-6 pm - 06.09.27.81.93 - sarrancoline@hotmail.fr 13 bis rue Venôse - La Châtre

MARKETS



LA CHÂTRE SATURDAY MORNING NEUVY-SAINT-SÉPULCHRE SUNDAY MORNING SAINT-AOÛT TUESDAY MORNING VIGOULANT TUESDAY MORNING, TWICE A MONTH VIJON MONDAY MORNING AND TUESDAY MORNING, TWICE A MONTH SAINTE SÉVÈRE WEDNESDAY MORNING, AND SUNDAY MORNING DURING THE SUMMER

CLUIS SUNDAY MORNING, TWICE A MONTH AND SUNDAY DURING SUMMER

FARM PRODUCE

Here are breeders, growers, cheese producers ... and they are ready to open the doors of their farms to us! Come and discover the work they do and share in their passion for quality products with a great taste.

A COMPREHENSIVE LIST OF FARMERS IS AVAILABLE IN THE TOURIST BUREAUX

LE PANIER BERRICHON

A set of farm products worked out by local farmers who are anxious to develop an agriculture of quality. Available information centre in La Châtre, the Musée des Traditions in Chassignolles, the Angibault Mill in Montipouret... For further information or for your orders, please contact the Association for the agriculture and rural development (ADAR) at the following number: 02.54.48.08.82

Discover a typical recipe of our region : the «pâté de Pâgues » (Easter Pie) on www.pays-george-sand.com, under the heading «local crafts and produce» - «recipe».

TO FIND MORE INFORMATION?



LA CHÂTRE CENTRAL TOURIST **INFORMATION BUREAU**

Tél. 02.54.48.22.64 Fax 02.54.06.09.15 ot.la-chatre@pactlachatre.com www.pays-george-sand.com 134, Rue Nationale - GPS : N46.58114° / E001.98675°

NOHANT TOURIST INFORMATION BUREAU

Tél. and Fax: 02.54.31.07.37 bureau-tourisme.nohant@laposte.net Place de l'église GPS: N46.62589° / E001.97503°

SAINTE SÉVÈRE TOURIST **INFORMATION BUREAU**

Tél. 02.54.30.69.02 - Fax 02.54.31.20.96 si.stsevere@wanadoo.fr - www.sainte-severe.com Avenue d'Auvergne - GPS : N46.48658° / E001.06989°

CLUIS TOURIST INFORMATION BUREAU

Tél. 02.54.31.22.13 Fax 02.54.31.20.96 syndicatinitiativecluis@orange.fr Place du Marché au Blé - GPS: N 46.54433° / E001.74861°

INDRE DEPARTMENTAL TOURISM COMMITTEE

COMITÉ DÉPARTEMENTAL DE TOURISME DE L'INDRE

Tél.. 02.54.07.36.36 Fax 02.54.22.31.21

berrylindretourisme@berry.fr - www.berry.fr Centre colbert - Bâtiment I - 1 rue Eugène Rolland - 36000 Châteauroux GPS: N 46.81076° / E001.70390°

| NOTES | | | |
|-------|--|--|--|
| | | | |
| | | | |
| | | | |
| | | | |
| | | | |
| | | | |
| | | | |
| | | | |
| | | | |
| | | | |
| | | | |
| | | | |
| | | | |
| | | | |
| | | | |
| | | | |
| | | | |
| | | | |
| | | | |
| | | | |
| | | | |
| | | | |
| | | | |
| | | | |
| | | | |
| | | | |
| | | | |
| | | | |

19